Item No.: 5A_Supp Date of Meeting: April 3, 2018 SOUNDTRANSIT West Seattle and Ballard Link Extensions Northwest Seaport Alliance and Port of Seattle | 4.3.18





System expansion

Sound Transit's system expansion means every few years new light rail, bus rapid transit and commuter rail stations open throughout the region, providing fast, reliable alternatives to congested roads.





Regional light rail expansion

By 2040: 116+ miles | 80+ stations | 16 cities connected

New approach to project development

- Enhance commitment to partnership, community engagement, collaboration, transparency and accountability
- Apply innovative ideas and lessons learned to streamline project delivery





Crossing 5 W Dravus St Ballard to Interbay downtown Seattle Smith Cove O Seattle South Center Lake Union O Denny Westlake Elliott Bay Midtown Int'l District/ Chinatown West Seattle to (90) Stadium 🔾 downtown Seattle (2035)SODO 😂 West Seattle Bridge Delridge 💍 Alaska Junction

Representative project

- Identifies mode, corridor, station areas
- Informs cost, schedule, operating needs

Project Flyover

Take a bird's-eye view tour of the representative project.

View Video:

https://vimeo.com/255646896

West Seattle project timeline



VOTER APPROVAL

2016

Alternatives development

PLANNING

2017-2022

Board identifies preferred alternative

Draft Environmental Impact Statement

Final Environmental Impact Statement

Board selects project to be built

Federal Record of Decision

PUBLIC INVOLVEMENT



DESIGN

2022-2025

Final route design

Final station designs

Procure and commission station and public art

Obtain land use and construction permits

A

CONSTRUCTION

2025–2030

START OF SERVICE



2030

Conversations with property owners

Groundbreaking

Construction updates and mitigation

Safety education

Testing and pre-operations

PUBLIC INVOLVEMENT

PUBLIC INVOLVEMENT

Ballard project timeline



VOTER APPROVAL

2016



PLANNING

2017-2022



DESIGN

2023-2026

CONSTRUCTION

2027-2035



2035

SERVICE

Alternatives development

Board identifies preferred alternative

Draft Environmental Impact Statement

Final Environmental **Impact Statement**

Board selects project to be built

Federal Record of Decision

PUBLIC INVOLVEMENT

Final station designs

Final route design

Procure and commission station and public art

PUBLIC INVOLVEMENT

Obtain land use and construction permits

Conversations with property owners

Groundbreaking

Construction updates and mitigation

Safety education

Testing and pre-operations

PUBLIC INVOLVEMENT



VOTER APPROVAL

2016



PLANNING

R DESIG

2017-2019

Alternatives development

Board identifies preferred alternative

2019-2022

Draft Environmental Impact Statement

Final Environmental Impact Statement

Board selects project to be built

Federal Record of Decision

PUBLIC INVOLVEMENT

Alternatives development process



LEVEL 1

Alternatives development

Early-2018

Conduct early scoping

Study ST3 representative project and alternatives

Screen alternatives

PUBLIC INVOLVEMENT

LEVEL 2

Alternatives development

Mid-2018

Technical analysis

Refine and screen alternatives

PUBLIC INVOLVEMENT

LEVEL 3

Alternatives development

Late-2018 / Early-2019

Refine and screen alternatives

Conduct Environmental Impact Statement (EIS) scoping

PUBLIC INVOLVEMENT

PREFERRED ALTERNATIVE*



Early-2019

^{*}The Sound Transit Board identifies preferred alternatives and other alternatives to study.

Community engagement and collaboration





Neighborhood Forums



Stakeholder Advisory Group



Elected Leadership Group



Sound Transit Board



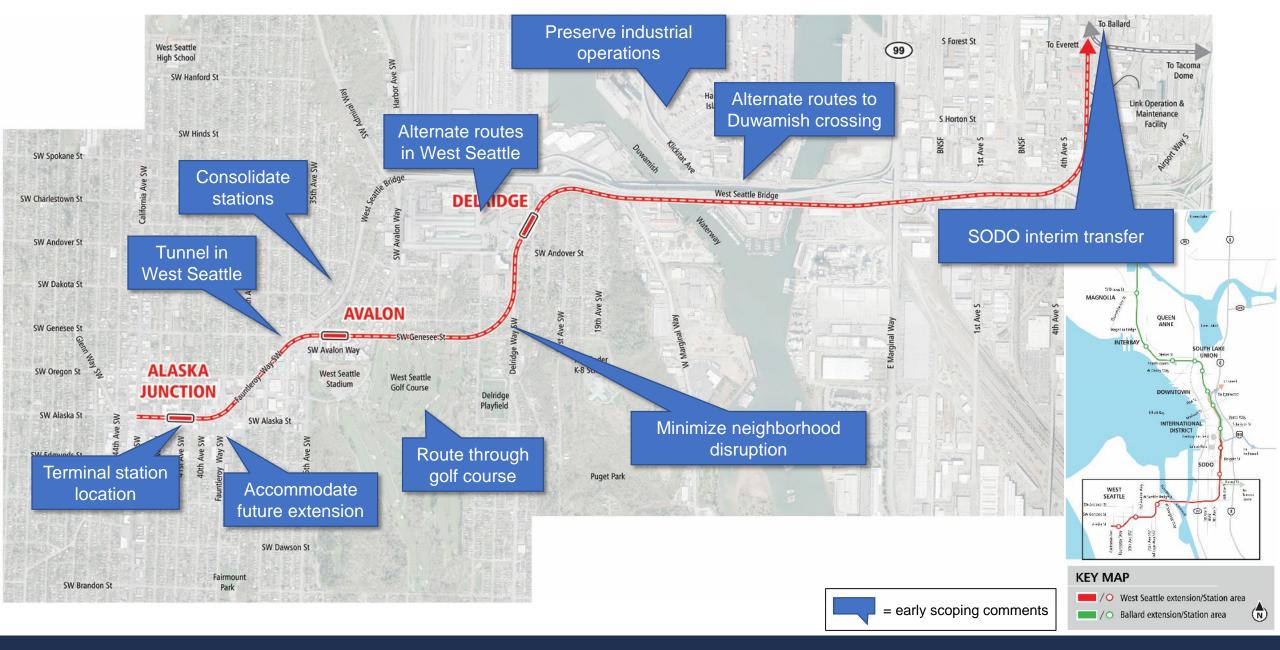


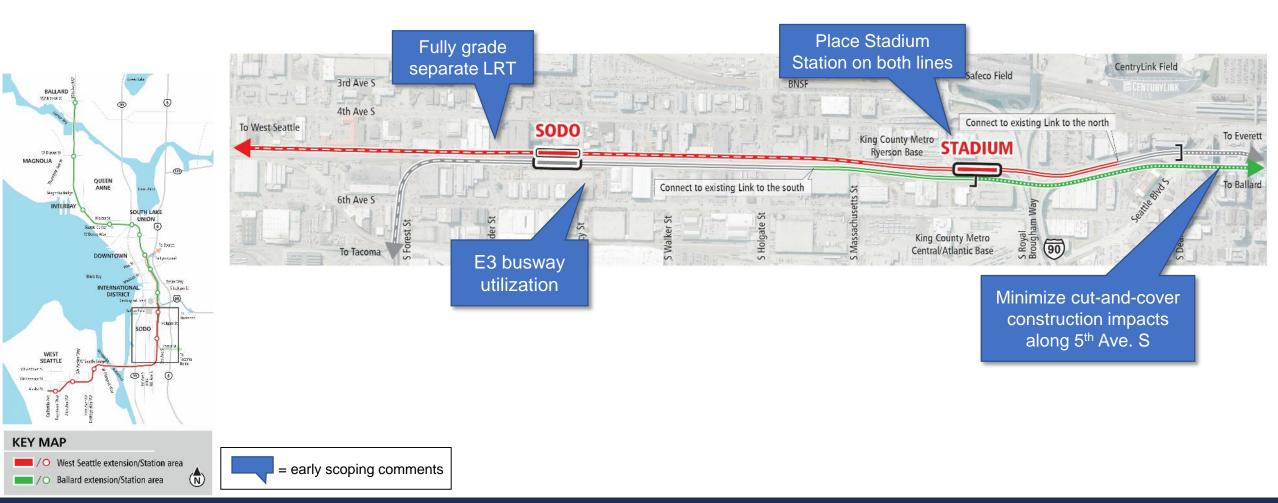


Highlights

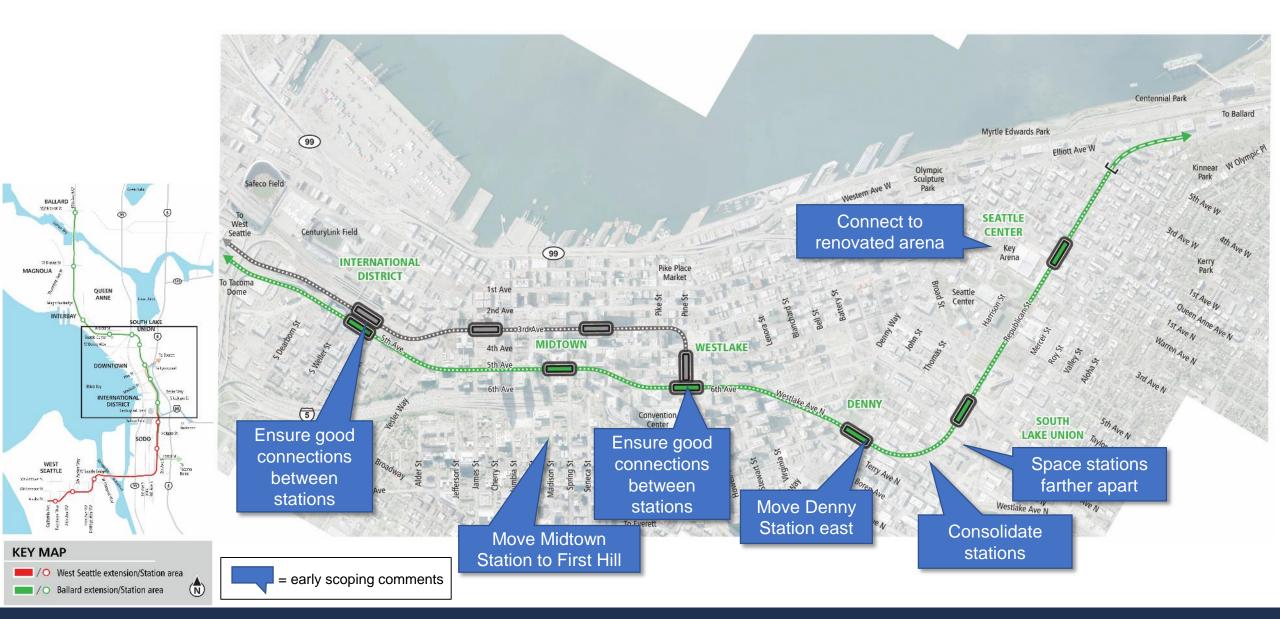
- 700+ people attended three public meetings
- 5,000+ visited online open house
- 8 agencies and Muckleshoot Tribe participated in agency meeting
- 2,800+ total comments received via meetings and other methods
- All comments will be captured in Early Scoping Summary Report

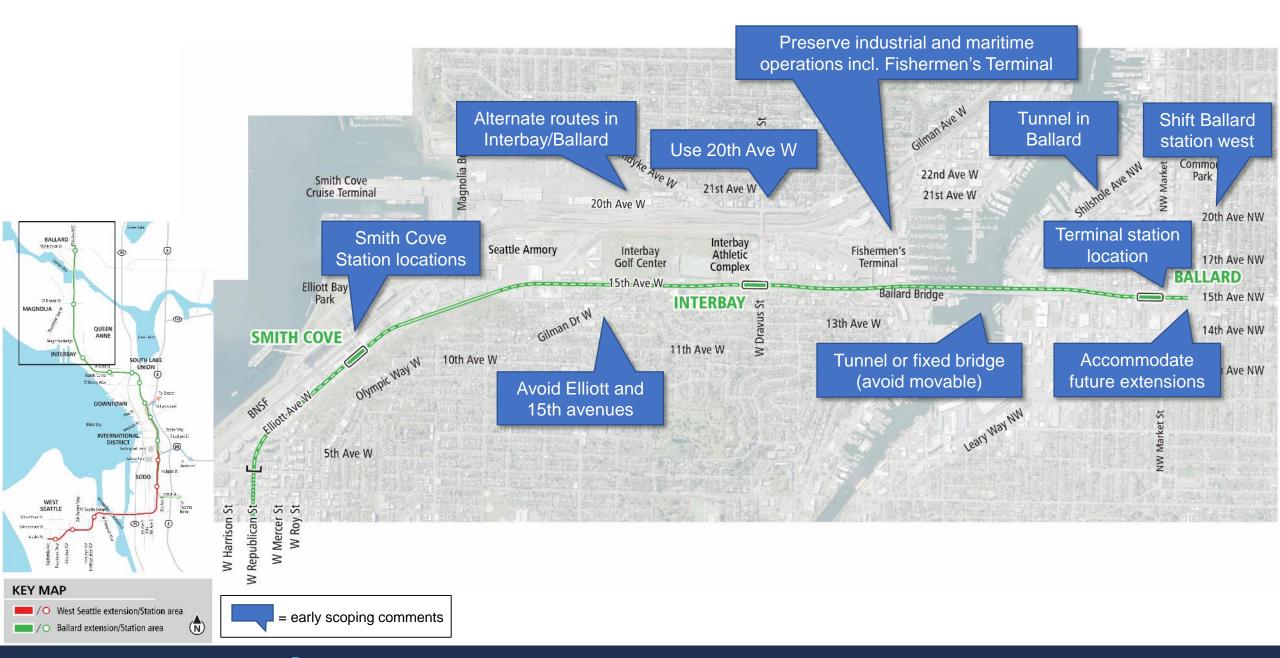














Agency coordination



Meeting dates subject to change.

Agency coordination

- Monthly *Interagency Group* meetings
- Upcoming Agency Workshops on stations (March/April) and water crossings
- Planning summer Station Charrettes
- Regular meetings to discuss key concerns (impacts to facilities, freight/maritime interests)

